TOWN OF WATERBURY ZONING PERMIT APPLICATION

Please provide all of the information requested in this application.

| Date: 4/2 | 5 23 Application #: 031-23 | | |
|--------------|--------------------------------|--|--|
| Fees Paid: | 150 + \$15 recording fee = 165 | | |
| Parcel ID #: | 900-0022.V | | |
| Tax Map #: | 10 777 000 | | |

Read the Zoning Regulations and familiarize yourself with the requirements. Failure to provide all the required information will delay the process of this application. Based upon the nature of the project you may need to submit additional information. For instructions on how to fill out this form please refer to the *Zoning Permit Application Instructions & Fee Schedule* available on the municipal website or at the municipal offices. Submit one copy of the completed application and a check payable to the *Town of Waterbury* according to the zoning fee schedule. For questions about the permit process, please contact the Zoning Administrator at 802-244-1018.

CONTACT INFORMATION

| | APPLICANT | PROP | ERTY OWNER | R (if different from Applicant) |
|----|--|--------------------------------|----------------------|--|
| | Name: JESSICA WRIGHT Name: | | | |
| | Mailing Address: 22 N. MAIN ST. | Mailin | g Address: | |
| | WATERBURY VT 05676 | | | |
| | Home Phone : 902 - 560 - 5595 | | Phone : | |
| | h l | | Cell Phone: | |
| | Email: Jesswright 15 Dgmail. com | Email | | |
| | PROJECT DESCRIPTION | | (| CHECK ALL THAT APPLY: |
| | Physical location of project (E911 address): SAME AS ABOVE | | | NEW CONSTRUCTION |
| | Lot size: Zoning District: | | | Two-Family Dwelling Multi-Family Dwelling |
| ìc | Existing Use: Home + Busivers Proposed Use: Same | | | □ Commercial / Industrial Building |
| | Brief description of project: Looking to add onto our Apt to | | | |
| | turn it into a 3 bedroom 21/2 bath. Bake Shop deck will also double in size, using same footprint. Ir A 325seft prep room the be added onto the commercial kit | | Shop or nt. Inclu | Comm./ Industrial Building Addition Comm./ Industrial Building Addition Accessory Structure (garage, shed) Accessory Apartment Accessory Apartment |
| 12 | Cost of project: \$ Estimate | ated start date: Shed July | 1023 House TBD | 🛛 🗆 Development in SFHA (including |
| | Water system: Town Waste | | | repairs and renovation) Other |
| | | ROPOSED | | USE |
| | Square footage: 2)72 Height: S | Equare footage: <u>3747</u> He | ight: Same | Establish new use |
| | Number of bedrooms/baths: 1 / 1 bath N | Number of bedrooms/bath: | 3 212 00 | h 🗆 Change existing use |
| | # of parking spaces: | # of parking spaces: | / | Expand existing use Establish home occupation |
| | | betbacks: front: SAME | | OTHER |
| | | ides: <u>5' / SAME</u> rea | - same | □ Subdivision (# of Lots:) |
| | ADDITIONAL MUNICIPAL PER | MITS REQUIRED: | | □ Boundary Line Adjustment (BLA) |
| | □ Curb Cut / Access permit □ E911 Address Request | | | Planned Unit Development (PUD) Parking Let |
| | □ Water & Sewer Allocation □ none of the above | | | Parking Lot Soil/sand/gravel/mineral extraction |
| | [Additional State Permits | s may also be required] | | □ Other |

Date created: Oct-Nov 2012 / Revised: July 2019

SKETCH PLAN

N Please include a sketch of your project, drawn to scale, with all required measurements - see Zoning *Permit Application Instructions*. You may use the space below or attach separate sheets. For plans larger than 11"x17" please provide a digital copy (pdf. file format) in addition to a paper copy.

| See attached | drawing | |
|--------------|---------|--|
| | | |
| | | |
| | | |
| | | |
| | | |
| | | |
| | | |
| | | |

SIGNATURES The undersigned hereby applies for a Zoning Permit for the use described in this application to be issued on the basis of the representations made herein all of which the applicant swears to be complete and true.

date plicant Signature Property Owner Signature date

CONTACT Zoring Administrator Phone: (802) 244-1018 Mailing Address: Waterbury Municipal Offices, 28 North Main Street, Suite 1, Waterbury, VT 05676 Municipal Website: www.waterburyvt.com

| OFFICE USE ONLY Zoning District/Overlay: DWN/DDR Review type: Administrative MDRB Public Warning Required: Review type: Administrative MDRB Public Warning Required: DRB Referral Issued (effective 15-days later): 4/2-7/23 DRB Mtg Date: 5/17/23 Decision Date: Date Permit issued (effective 16-days later): | REVIEW/APPLICATIONS: Conditional Use Waiver Site Plan Variance Subdivision: Subdv. BLA PUD Overlay: MDDR SFHA RHS CMP Sign Other |
|---|---|
| Authorized signature:Date: | □ n/a |

TOWN OF WATERBURY SITE PLAN REVIEW INFORMATION

| Date: | Application #: |
|--------------|-----------------------------------|
| Fees Paid: | (\$15 recording fee already paid) |
| Parcel ID #: | |
| Тах Мар #: | |

This Site Plan Review information sheet supplements the Zoning Permit Application. Please provide all of the information requested on both forms. Read the Zoning Regulations and familiarize yourself with the requirements. Failure to provide all the required information will delay the process. Submit one copy of the completed forms and a check payable to the *Town of Waterbury* according to the zoning fee schedule. For questions about the permit process please contact the Zoning Administrator at 802-244-1018.

PROJECT DESCRIPTION

| Proposal for a 1,575 sq. ft. two-story addition and a shed at 22 N. Main St. The existing 1-bedroom, 1-bath apartment would be enlarged to become a 3-bedroom, 2.5 bath apartment. The first-floor — addition will include an expanded deck facing the driveway and a 325 sq. ft. prep room to be added | |
|---|--|
| onto the commercial kitchen. | |

SITE PLAN REVIEW CRITERIA

Please utilize the check list to ensure your proposal addresses each relevant Site Plan Review criteria:

- Adequacy of traffic access
- Adequacy of circulation and parking
- Adequacy of landscaping and screening (including exterior lighting)
- Requirements for the Route 100 Zoning District
- _____ Special considerations for projects bordering Route 2, Route 100, or Interstate 89

SITE PLAN SUBMISSION REQUIREMENTS

Before an application for site plan review is considered complete, the applicant shall file a site plan, clearly drawn to the largest practical scale, showing the following:

- Location and dimensions of lot lines, names of adjacent landowners, all easements, utilities, and existing and proposed structures.
- All access to public streets or roads, parking and service areas, pedestrian walkways, curbs and stormwater drainage.
- Pedestrian and vehicular circulation, including parking lot layout, entrances to structures, signs, and lighting.
- Building elevations and footprints.
- Detailed site grading and landscaping, indicating existing and proposed trees, shrubs, and ground cover.
- Two copies of all plans.
- For plans larger than $11^{\circ}x17^{\circ}$ please submit a digital plan set in addition to the paper copy (pdf. file format).

CONTACT Zoning Administrator Phone: (802) 244-1018 Mailing Address: Waterbury Municipal Offices, 28 North Main Street, Suite 1, Waterbury, VT 05676 Municipal Website: www.waterburyvt.com

| Date: | Application #: | |
|--------------|----------------------------------|--|
| Fees Paid: | (\$15 recording fee already paid | |
| Parcel ID #: | | |
| Tax Map #: | | |

TOWN OF WATERBURY OVERLAY DISTRICT INFORMATION

This Overlay District information sheet supplements the Zoning Permit Application. Please provide all of the information requested on both forms. Read the Zoning Regulations and familiarize yourself with the requirements. Failure to provide all the required information will delay the process. Submit one copy of the completed forms and a check payable to the Town of Waterbury according to the zoning fee schedule. For questions about the permit process please contact the Zoning Administrator at 244-1018.

PROJECT DESCRIPTION

Proposal for a 1,575 sq. ft. two-story addition and a shed at 22 N. Main St. The existing 1-bedroom, 1-bath apartment would be enlarged to become a 3-bedroom, 2.5 bath apartment. The first-floor addition will include an expanded deck facing the driveway and a 325 sq. ft. prep room to be added onto the commercial kitchen.

Fill out only the relevant section(s) & utilize the following checklists to ensure your plans include all the required information.

DOWNTOWN DESIGN REVIEW OVERLAY DISTRICT (DDR)

DESIGN STANDARDS:

For Historic Structures (applying to all structures listed on the National Register of Historic Places):

- Original materials or materials typical of the architectural style are preserved or replaced with like materials to the extent feasible and appropriate.
- Historic building features shall be preserved or replicated to the extent feasible and appropriate.

For projects within the Historic/Commercial Sub-District:

- New building designs shall reinforce historic streetscape
- patterns, including orientation and setbacks.
- New buildings shall maintain overall height, size, П massing, scale, and proportions compatible with those of buildings in the vicinity.
- New additions are designed to complement and be com-patible with the original structure.
- Project design reinforces a pedestrian streetscape.
- On-site utilities shall be buried and utility boxes are screened from public view if the utilities along the street serving that structure are also buried.
- Buildings, or portions thereof, having eaves heights of 20п feet or less above ground level incorporate moderately to steeply pitched roofs, unless the another roof type is appropriate.


For projects within the Mixed-Use Sub-District:

- Building sites, including road and pedestrian networks, are designed in a manner that is integrated and compatible with adjoining parcels and areas.
- A proposed project located next to or facing a historic П structure incorporates similar or complementary building features.
- New buildings are oriented to front upon, and relate both functionally and visually to, primary access roads.
- On-site parking is situated to the rear or on the sides of п structures, where feasible and appropriate.
- The primary facades of principal structures are clearly defined through the placement of one or more prominent entryways, pedestrian walkways, or landscaping features.
- Building facades and rooflines are designed so as to re-duce the perceived mass, scale, and uniform impersonal appearance of large buildings and additions, and to provide visual interest.
- Clearly defined pedestrian walkways are provided through parking areas, between buildings, and from public sidewalks to the site.

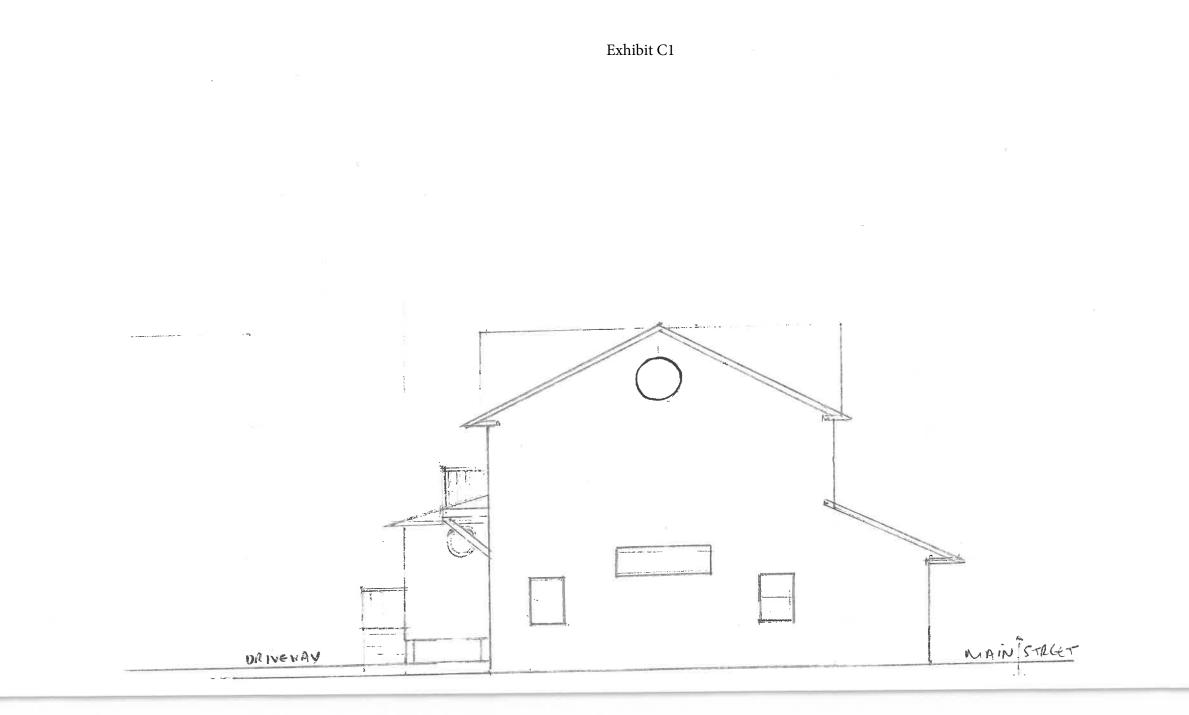
SUBMISSION REQUIREMENTS:

- lpha All information required under Site Plan (see Site Plan Application)
- Proposed architectural elevations (for each exterior wall) showing door and window types and placement, and other ø exterior details
- A description of all materials to be used on the exterior of building
- × Photos of the existing building(s) on the site and adjacent and facing parcels
- For demolition of a structure listed on the National Register of Historic Places see additional requirements within the R 'n Regulations.

SKETCH/AREA TABLE ADDENDUM



APEX SOFTWARE 800-858-9958



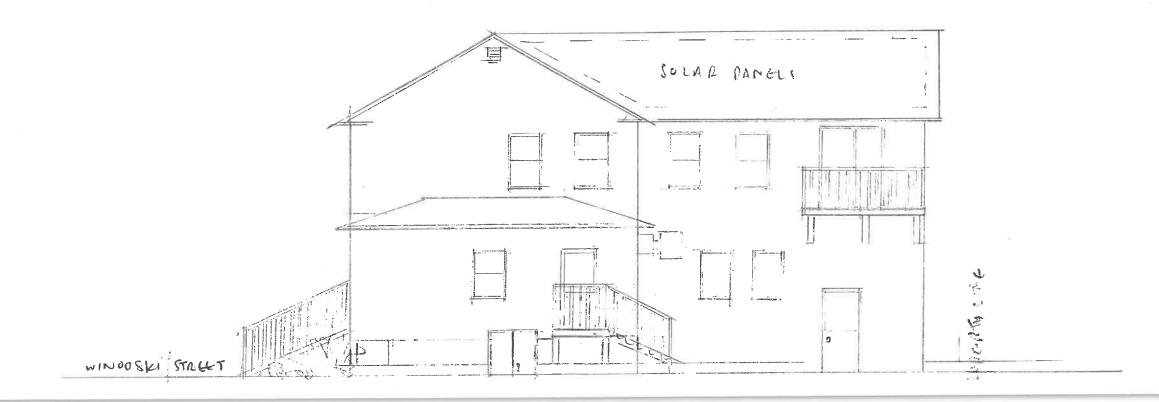


Exhibit C2

SCALE 18" = 1'



Exhibit C3

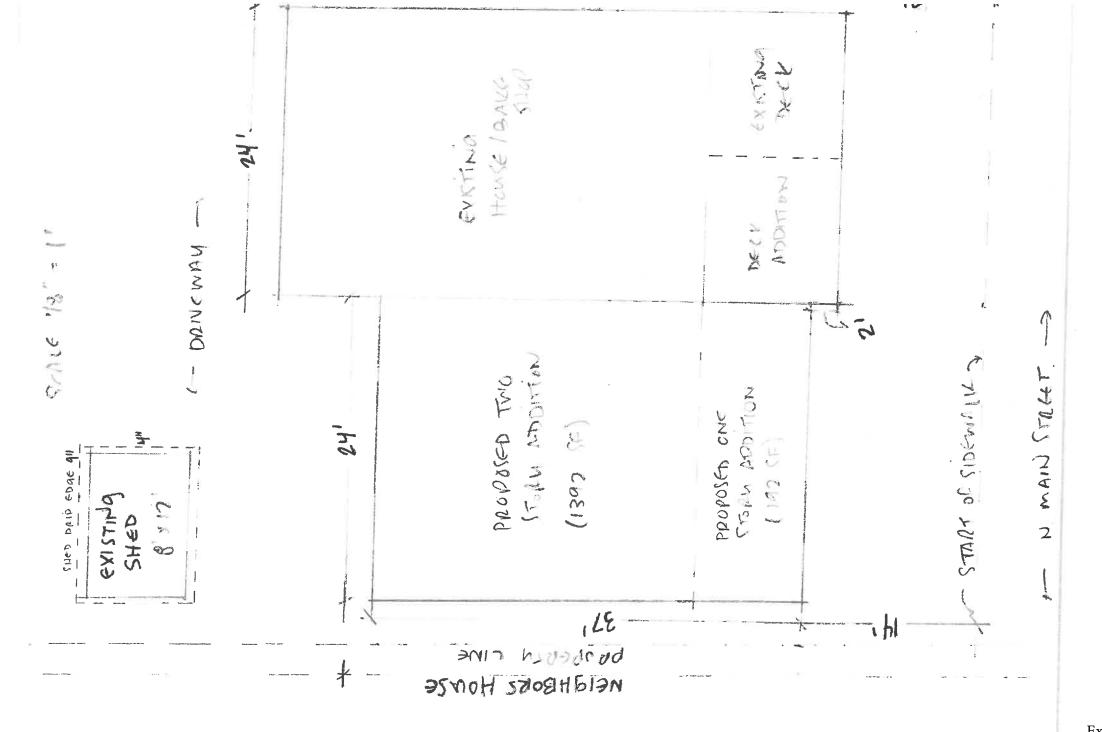


Exhibit C4

22 North Main Street : 1 of 3

White vinyl Corner Trim Detail:




New Downward Exterior Lights- All Matching:



White Vinyl Lattice Detail for under deck:

Veranda 2 ft. x 8 ft. White Garden Diamond Vinyl Lattice

★★★★★ (915) ∨







Standing Seam Roof: Slate Gray



Continuation of 22 north Main Street: 2of 3

No Cornice Detail on house, we will stay with existing style and continue existing style onto new addition. See picture of current:



Soffit will match existing soffit, See picture of current white 4" soffit: (Also Shown in Above Picture.)



Deck Material will match current deck and current treatment:





Cont. of 22 North Main Street: 3 of 3 Style of New Windows and window trim:





We are proposing to add on a total of 1,584 square feet. The addition will be a 192square foot single story addition and a 1,392 square foot, two story addition.

The new structure will have 4" horizontal vinyl siding and current house will also get update siding to match new addition.

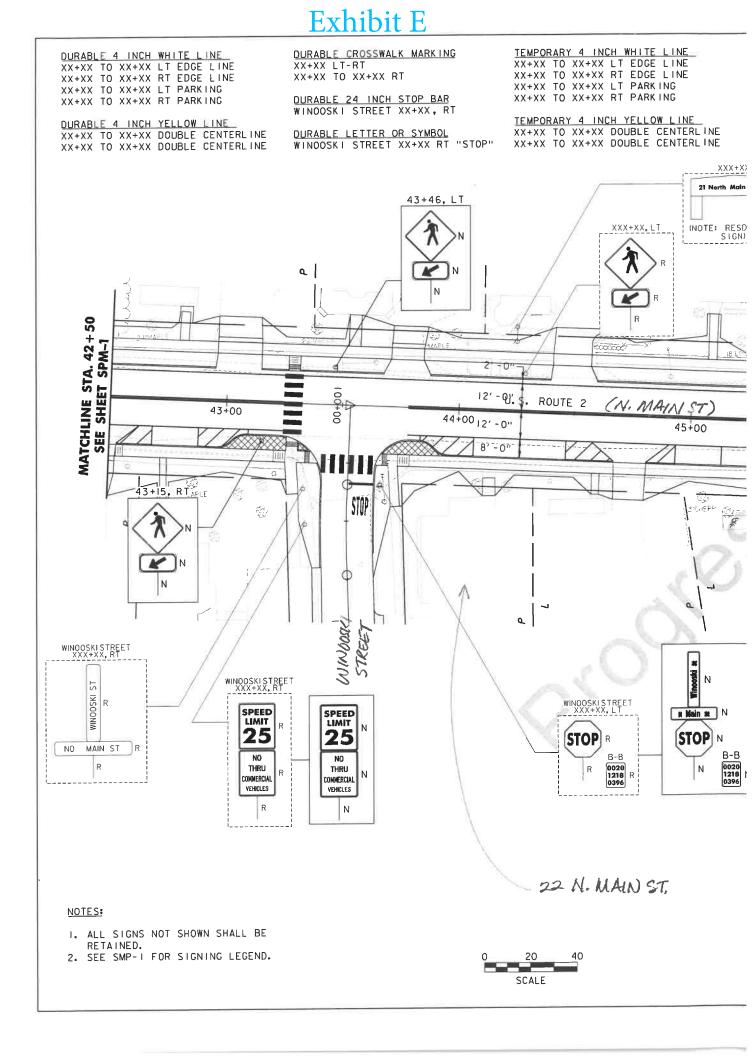
The roof will become a metal standing seam roof. The roof will get proper ice breaks and snow guards installed. The current solar panels will move to both sides of the roof on the new addition.

The current bake shop deck will expand and become the entire width of the current structure, the depth will stay the same. We will match existing pressure treated wood design that was approved by the DRB in 2016. White vinyl lattice will be placed under the deck to match current lattice.

Corner Trim will match existing white vinyl corner trim style. We will match our current structure and not have any cornice details on our new addition.

All windows will be updated to white vinyl windows. The new addition will match current roof/structures height and not exceed the current structures overall height.

New exterior lights will all be downward facing, match and go next to all doors on main street.



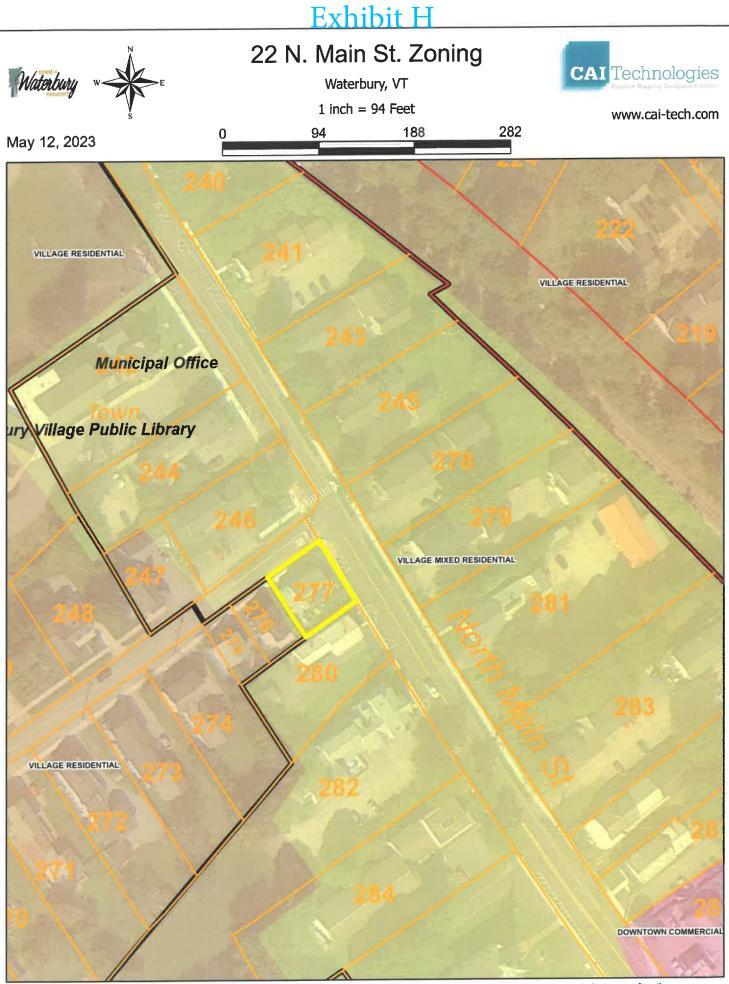
<u>Exhibit F</u>



XHIBIT



Data shown on this map is provided for planning and informational purposes only. The municipality and CAI Technologies are not responsible for any use for other purposes or misuse or misrepresentation of this map.



Data shown on this map is provided for planning and informational purposes only. The municipality and CAI Technologies are not responsible for any use for other purposes or misuse or misrepresentation of this map.

Exhibit I

Waterbury Village Board of Trustees Meeting **Main Street Fire Station** October 14, 2015

Attendees: P. Howard Flanders, Village President; Lawrence Sayah, Natalie Sherman, Trustees; William Shepeluk, Municipal Manager; Ryan Morrison, Zoning Administrator; Chad Ummel, Recreation Director; Anne Imhoff, ORCA Media; and Denise McCarty, Board Secretary.

Public: Everett Coffey, Jessica Wright, Zoe Gordon.

Opening and Call to Order

P. Howard Flanders called the meeting to order at 7:00 pm.

Consider any modification to the agenda

The Trustees added C. Ummel to the agenda to discuss requesting a permit for building a shed at the dog park.

Anne Imhoff discussed concerns about traffic yielding in the rotary and people not traveling in the rotary correctly. She asked if police could monitor the traffic pattern.

Consider Jessica Wright On-Street Parking Request on North Main Street

Jessica Wright is interested in putting in a bakery at 22 North Main Street. Currently, there is room for 2 parking spaces. She is proposing to convert some of the lawn to two additional parking spaces. These spaces would be used for employee parking. Patron parking would be off street parking at 22 North Main Street. Her proposal to the Board of Trustees is two on street patron parking spaces on 22 North Main Street to accommodate six seats in the bakery. Ryan Morrison discussed the zoning requirements for this project and confirmed it met the requirements. The Development Review Board will review her application on November 4th at 7 pm but she currently meets the zoning requirements of an eating establishment. Public attendees had concerns regarding the traffic flow on Winooski Street if the bakery was approved. L. Sayah made a motion to approve two on street parking spaces on 22 North Main Street to accommodate 6 seats for the proposed bakery. The motion was seconded by N. Sherman and passed unanimously.

Consider Possible Lease of 51 South Main Street For Use as Parking and Potential Dates for **Public Meeting**

The Board of Trustees and Zoe Gordon discussed the possible lease of 51 South Main Street for use as a parking lot. N. Sherman made a motion to authorize Dan Johnson, the Municipal Manager, P. Howard Flanders and the Village of Waterbury attorney to develop the terms and conditions of a lease for 51 South Main Street. The lease would be reviewed at a later time. The motion was seconded by L. Sayah and passed unanimously.

Update on Boundary Survey of 51 South Main Street and Cost to Elevate the Structure The Municipal Manager reviewed the map with P. Howard Flanders. No action was taken at this time.

Update on Results of Parking and Traffic Enforcement Shifts by Police Department to Date The Municipal Manager does not have results at this time.

Update on Appeal of Hubacz Personnel Decision