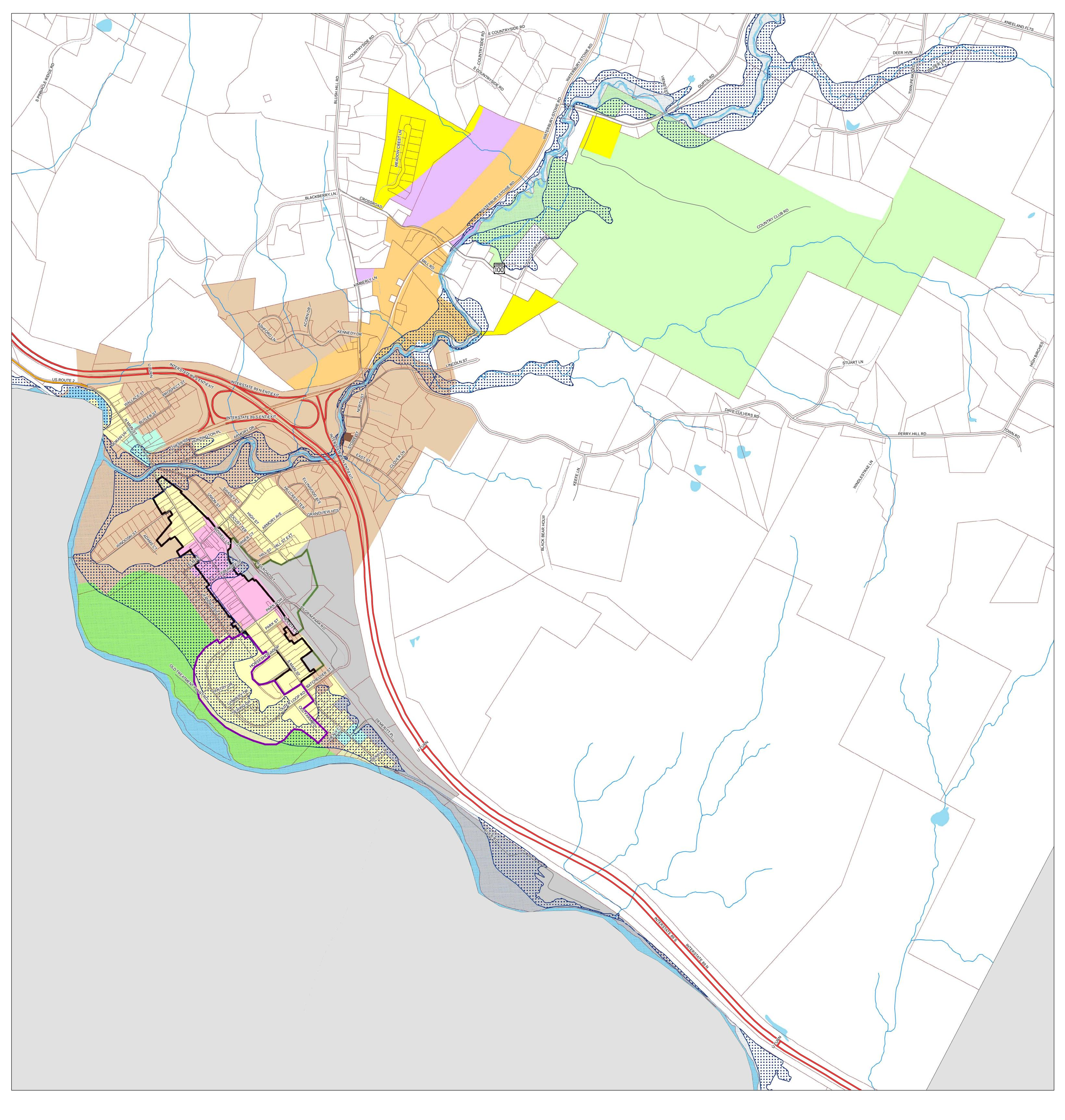
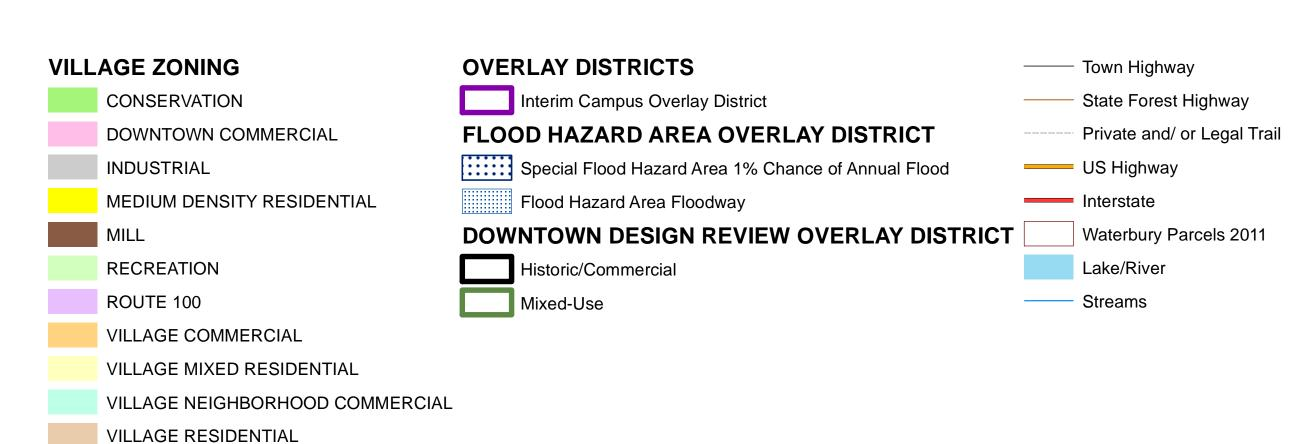
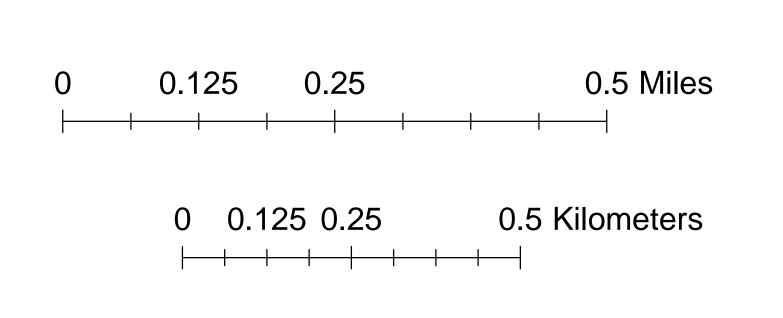

Waterbury Village Zoning 2013









as the original source.

Roads: VCGI/E911 2012; Railroads: VCGI 2000
Surface Water: CVRPC Surface Waters Data 1999
Zoning: CVRPC and Waterbury 2007
Preliminary NFIP: USDA, 2012.
Down Town Designated Districts: CVRPC and Waterbury, 2008.
Parcels: CVRPC and Waterbury 2011.

Created April 2006 by CVRPC Updated 2/7/13
Location: N:\Towns\Waterb\VillageZoningMap_2013
Map is for planning purposes only. Data is only as accurate